



SHORTEN AND BARRETT RESERVE

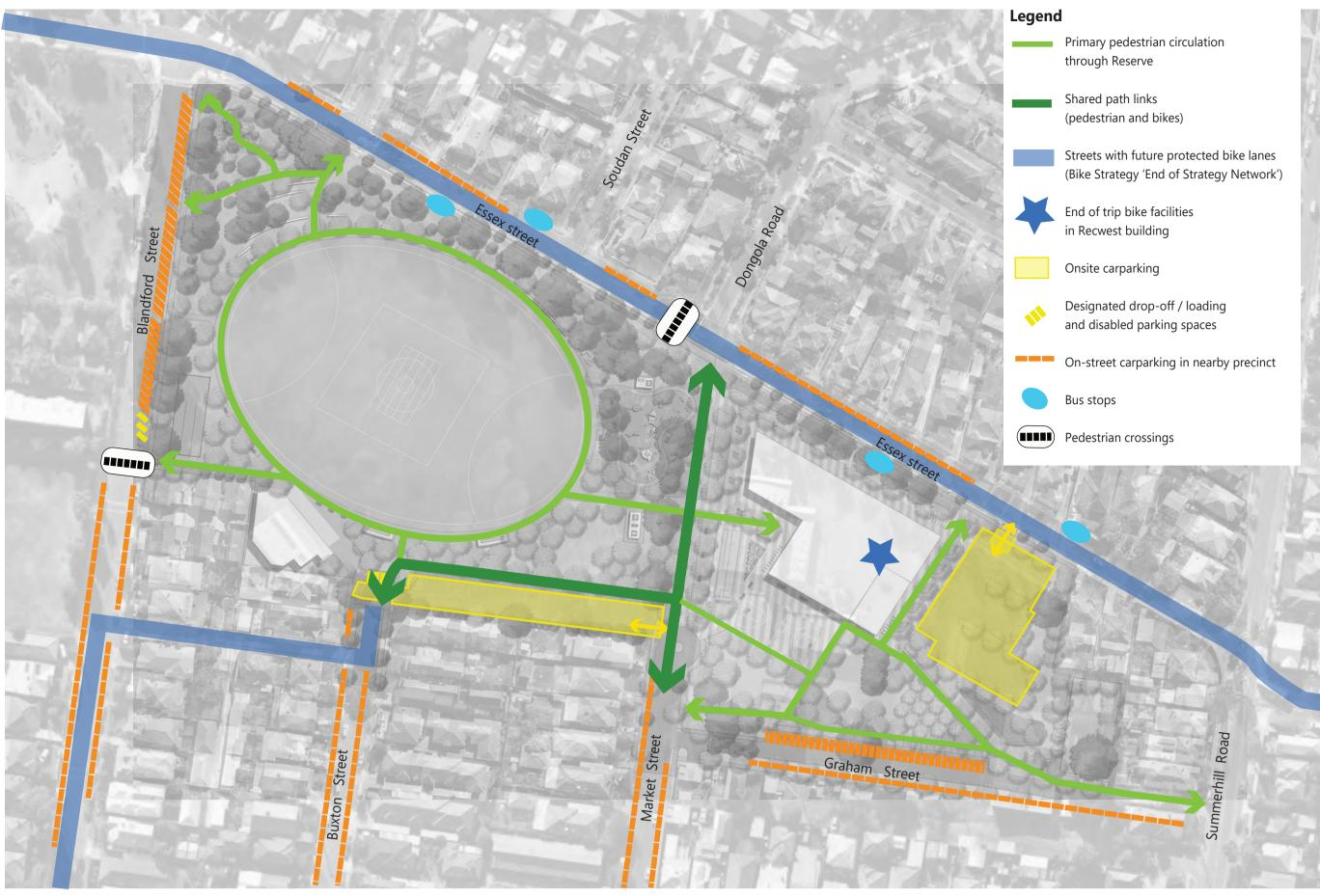
MASTERPLAN

Overall Site Plan

Legend		
0	Refurbished pavilion that meets SSA guidelines (to include female friendly facilities). Inclusion of additional storage space for sports clubs.	
2	New Recwest (refer to building concept) including replacement Scout facilities	
3	New picnic and BBQ facilities	
4	Netball / basketball / multiuse court with seating and lighting	
5	Bocce court with seating and arbour	
6	Cafe seating plaza	
7	Existing playground, expanded around existing trees, to include water play	
8	Proposed closure of Market Street, with shared path connection to Essex Street	
9	Meeting room breakout space	
10	Playing field with goals and nets	
1	Perimeter path with low fencing and seating	
12	New multi-use cricket nets	
B	Sheltered spectator seating	
14	Raingarden for stormwater treatment, investigate storage and reuse for irrigation	
15	Formalise on street parking on Graham Street (remains closed)	
16	Investigate increased on-street parking Blandford Street	
	Scouts outdoor storage area (fenced)	
18	Informal nature play connection	
19	Drop off zone	
20	Existing scoreboard	
A	Designated disabled and dron-off parking	

not to scale Sept 2020





Movement and Transport



Formal Recreation Facilities



SHORTEN AND BARRETT RESERVE

MASTERPLAN



Tree Canopy



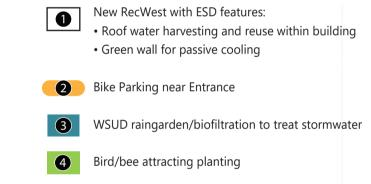
ESD Features

Site Diagrams









Paved/hard surface stormwater to be treated by WSUD

not to scale	
Sept 2020	





Exercise equipment and seating edges

Bocce court



Paved links



Oval perimeter path and seat wall



SHORTEN AND BARRETT RESERVE

MASTERPLAN



Tree-lined paths and linking spaces





Shaded seating within landscape

Nature play element among existing trees

Multi-use court



Picnic and barbecue shelters

Example images of site features



not to scale Sept 2020



Location Plan



SHORTEN AND BARRETT RESERVE

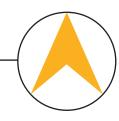
MASTERPLAN



Site Analysis Plan

Site Context

not to scale



Sept 2020